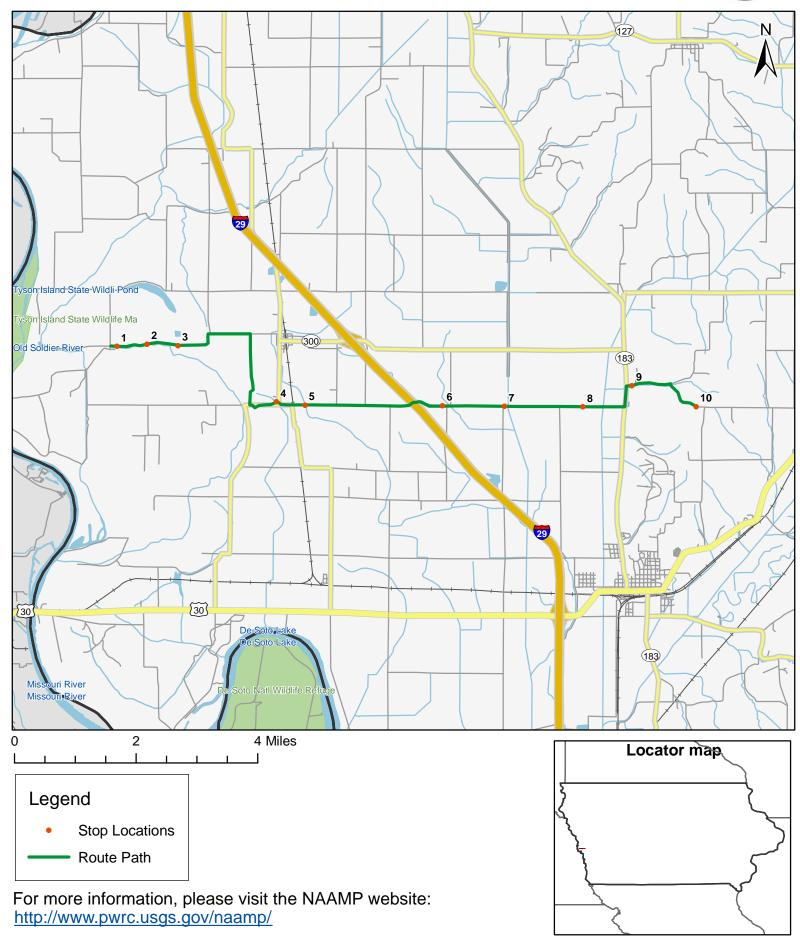
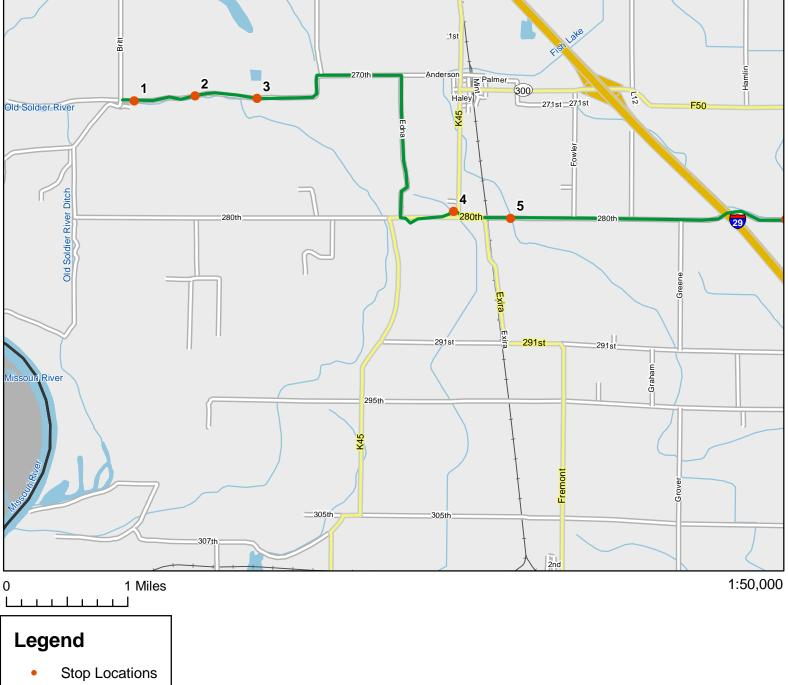
North American Amphibian Monitoring Program

Route: 360114 Modale, IA

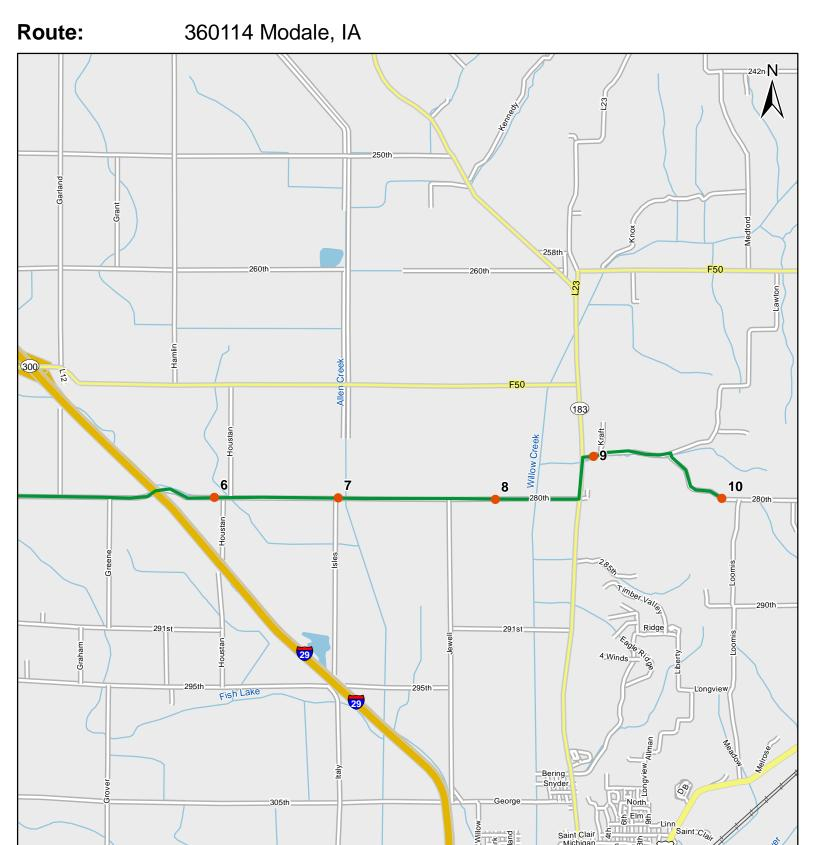




Route: 360114 Modale, IA 1st 3 Palmer Haley 2 271st 271st F50 Old Soldier River 5



Route Path



1:50,000

Legend

Stop Locations

Route Path

1 Miles



Frog and Toad Call Survey Route Description

Route ID 360114

| Established: | |
|--------------|--|
|--------------|--|

| Site Number | Name | County | Latitude | Longitude | Directions |
|-------------|------|----------|------------|-------------|---|
| 1 | 0.1 | Harrison | 41.6184006 | -96.0670013 | Start at intersection of Britt and 270th facing east. Drive 0.1 mile east. Stop at sign on left side of road. CReek with wet areas on right. |
| 2 | 0.6 | Harrison | 41.6189995 | -96.0568008 | Go 0.5 miles east. Stop just before the 'curve in road' sign. Stagnant pool on right side of road. |
| 3 | 1.2 | Harrison | 41.6186981 | -96.0463028 | Continue approximately 0.5 miles east. Stop where creek crosses under road. |
| 4 | 0 | Harrison | 41.6044006 | -96.0130997 | Mileage counter starts over at intersection of K45 and 280th. Cattails in ditches all along K45 at this intersection. |
| 5 | 0.5 | Harrison | 41.6035004 | -96.0034027 | Drive 0.5 miles east on 280th and cross over RR tracks. Stop at stream crossing under road. |
| 6 | 2.9 | Harrison | 41.6034012 | -95.9570007 | Continue east. Cross over 29. Stop by very deep ditch filled with water on left side of road just before you get to Houstan. Hwy 29 traffic did not seem overwhelming though it is fairly close |
| 7 | 4 | Harrison | 41.6032982 | -95.935997 | Continue east on 280th. Stop between Isles Ave. and Bridge. |
| 8 | 5.4 | Harrison | 41.6030998 | -95.9095001 | Continue east on 280th. Stop by low area and deep ditch - looks like stream through field on left side. By field pull off. |
| 9 | 6.8 | Harrison | 41.6085014 | -95.8928986 | Take a left on Loess Hills trail and then a right on Lawton trail. Stop 0.2 miles at creek running along rigt hand side of road. |



| 10 | 8.1 | Harrison | 41.6030998 | -95.8712006 | Fork right onto 280th. Stop in hillside |
|----|-----|----------|------------|-------------|--|
| | | | | | where creek runs along the right side of the |
| | | | | | road in the woods. |